
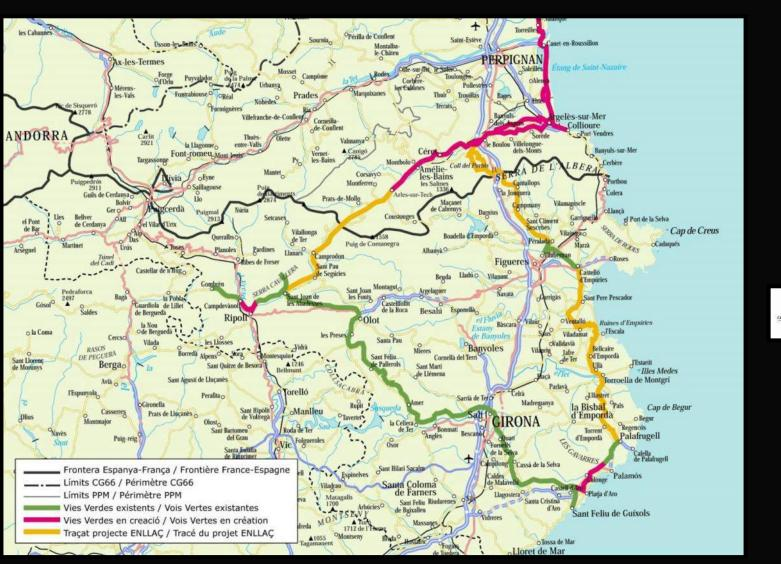


@viesverdesgi@pirinexus



### **Greenways + cycle tourist routes + roads slow traffic**





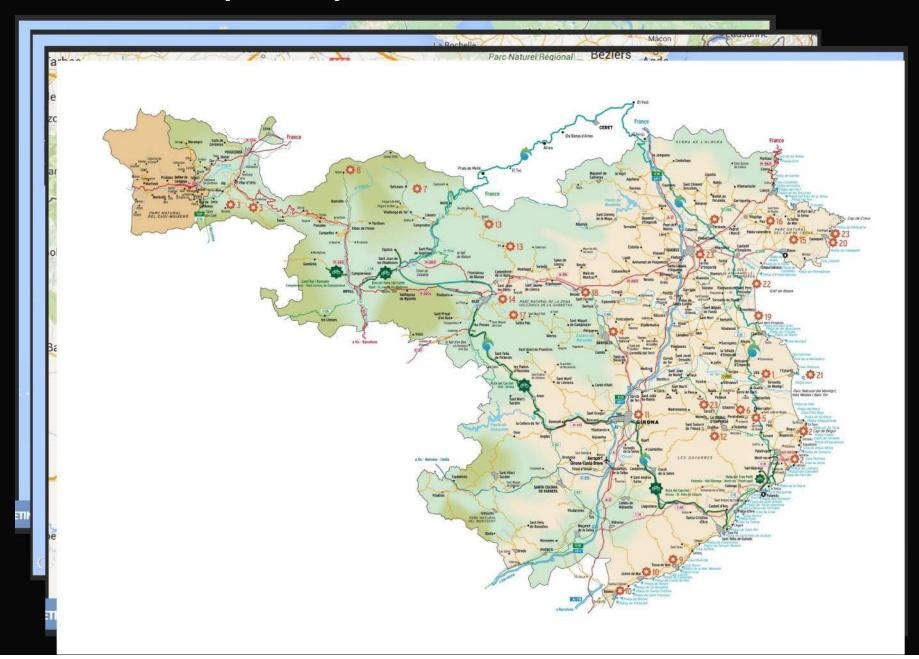








### Europe - Spain - Catalonia - Girona




### Pirinexus in numbers

- 353 km.
- Crossing 53 municipalities and 8 counties.
  - + 700 signals.
  - Web: www.pirinexus.cat
  - Guide of the route in 4 languages.
    - + 400 touristic services

(Accommodation, Restaurants, Renting Bikes, Transfers...)

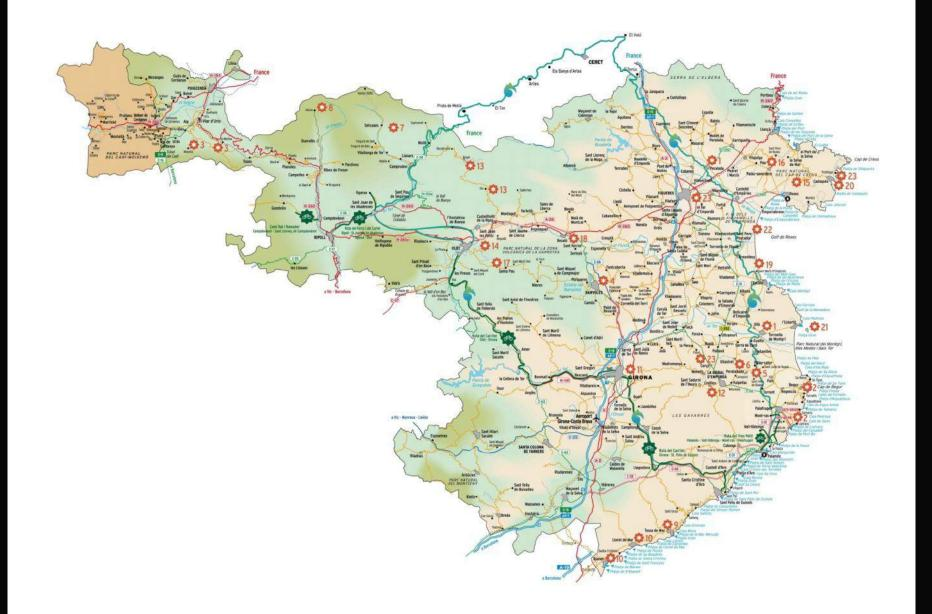
### Regular signalisation






# From Pyrenees to Costa Brava

















### **Tourism services + Quality label**



### Bed & Bike






### What we have?



# Costa Brava Best of the World 2012 Top Travel Destinations























### Volcanoes





### Wetlands





### **Protected** areas









## History





### **Nature**



### **GIRONA - Cities**



### Culture







# Historical heritage



### Gastronomy







How we sell it....

# Website



### Bed&Bike

### BED&BIKE



The cycle tourists who visit us come to seek out the quality of our environment and to enjoy what it has to offer in terms of culture, gastronomy and so on. At the Girona Greenways we are taking a step forward by establishing a quality label, the Bed and Bike label, for the tourist services associated with our routes. This brings us into line with European standards.

The Bed&Bike label provides an assurance that the establishments holding it  $\cdot$  particularly accommodation and restaurants – offer suitable services which have been specifically thought out for cycle tourists: single night stays, areas for storing and renting bicycles and for renting and drying equipment, repair kits, appropriate menus for cyclists, useful information for cycle tourists, among others

Enjoy our Bed&Bike!

DOWNLOAD PDF



< 0



Ruta del Carrilet I Ambit Rural

Camping Girons -

Ruta del Carrilet I

La Filadora

Ruta del Carrilet II Hotel Ultonia





VIESVETESGIRONA

CP 17868 1. 572.72.64.95 8. 572.72.64.95

Shurr if ring the part de l'estació de l'arri jour de les Ababesses, a 120 Km de Barcelona, 17 de Chrone, il par de la de sorbe de la Baix del terro i del carbo, entre lligió il so mess d'Oppesa, il major escació de reconsidantes del terroriant la collòsi seguite reconder i adaptet per poder allegar Nó allergaisses. Disposere d'haltiscorio adaptados per a perso-

Es an guer donn les failless del recht antic de la ville, on destingen et point vell, et incincile. Ottante anne de larges de fracchens i dispina territe de fracchens adaptacles. Caralys

Q 🖹 🚳 NAMINA RUTA 💥 FOR

MAPA RUTES X

**ESTABLIMENT** ADHERIT AL



Ruta cicloturística catalana

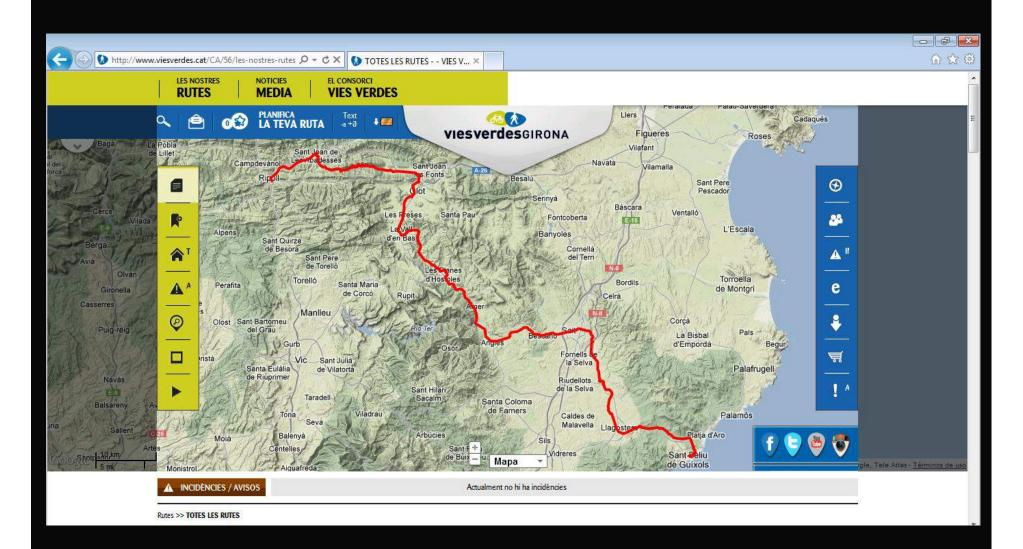


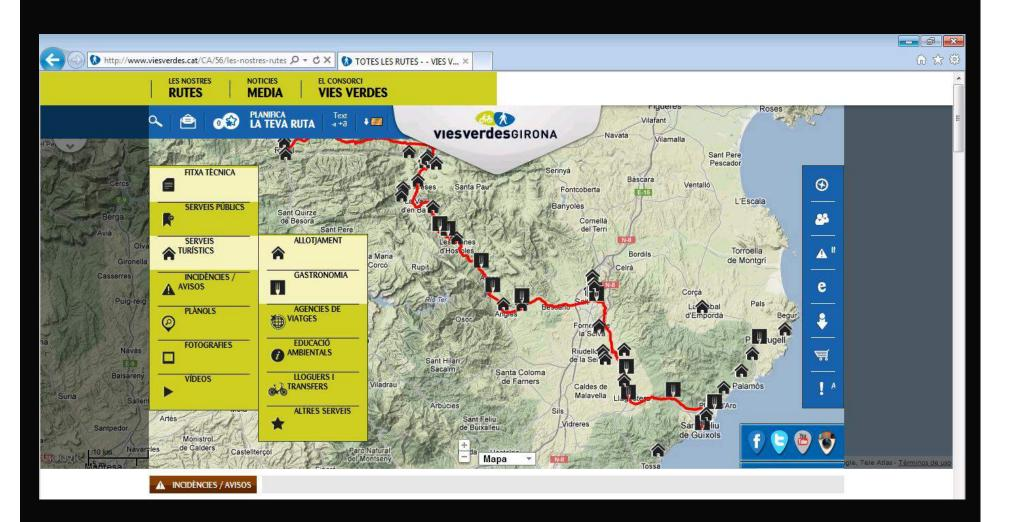
Avinguila Ramon Fulch 13, 25 - 17601 Grossa - 1 572 4E 67 50 - F 972 4E 67 57 - Inhidestruction and 2012 G Consunt de les Viss Verdes de Grossa | Nota Logid | Publica de Privadas | Crisdio

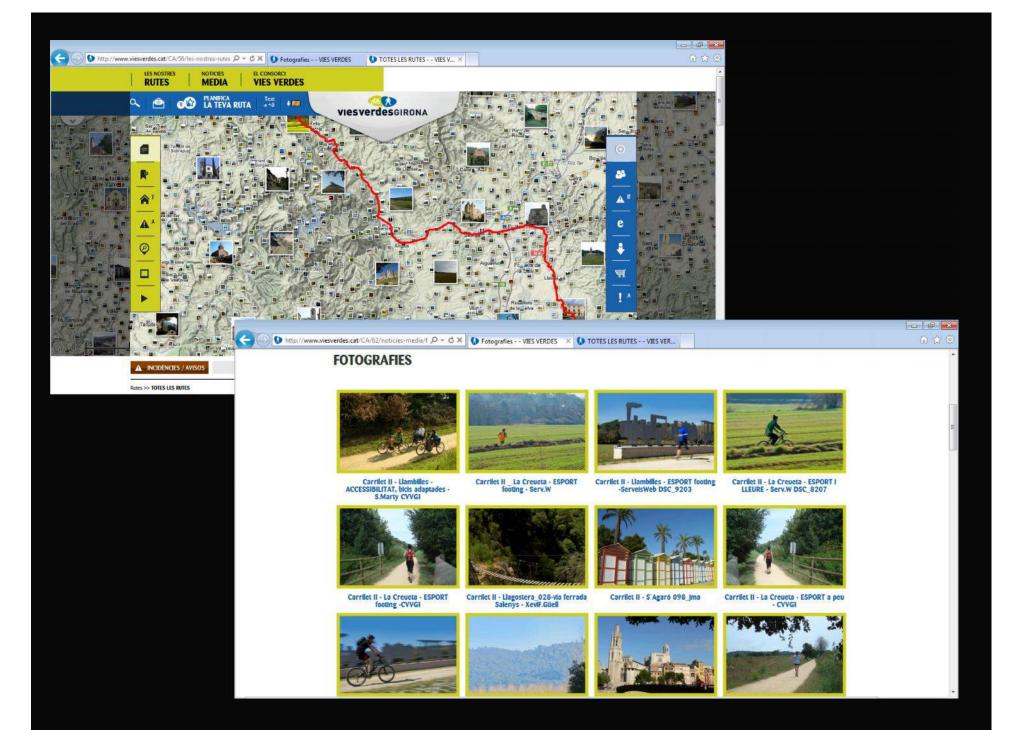












### Seduction by image



















Stop waiting for visitors... GO!







# Fairs are still great... But work before!



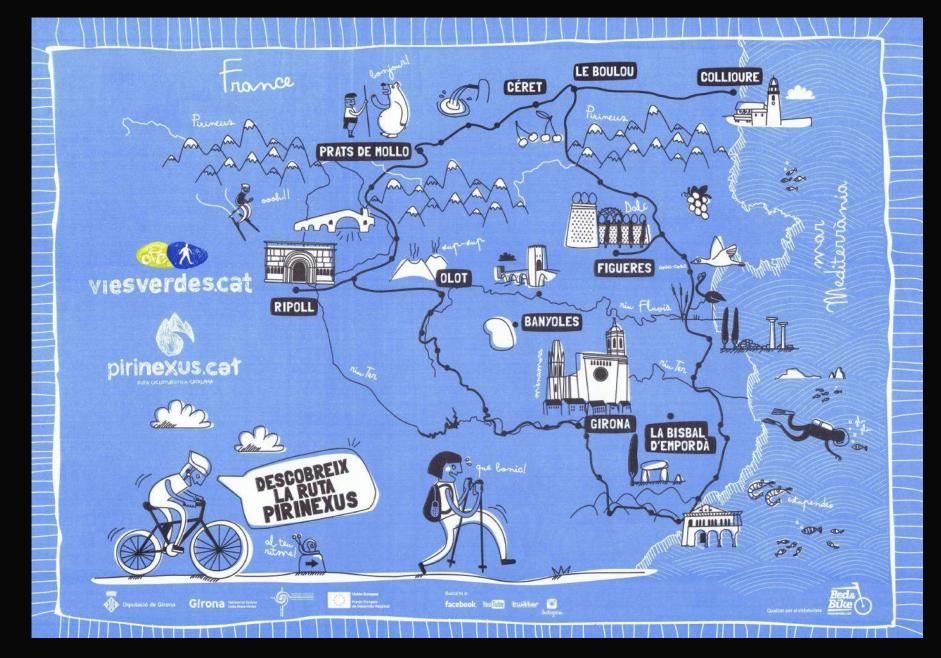








Place your product everywhere...





### Interact! Answer! Ask! Play!





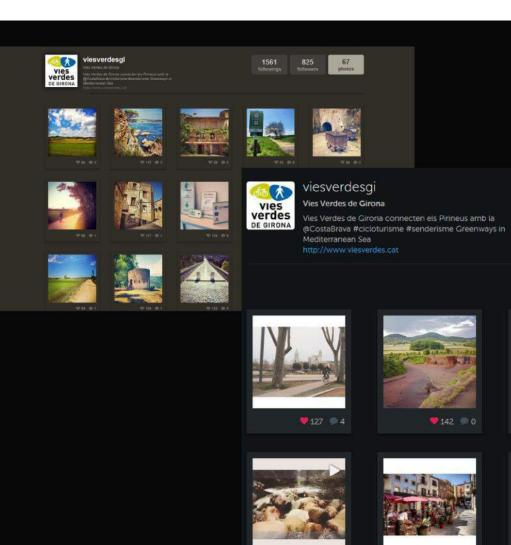




#### #TBEX BLOG TRIP Bike the Rail Trail

VIES VERDES DE GIRONA Girona - Costa Brava. 24-26 Setembre 2012.

Segueix els blocaires seleccionats! #incostabrava







Send message

Edit groups


187 media 1688 followers

1745 followings



































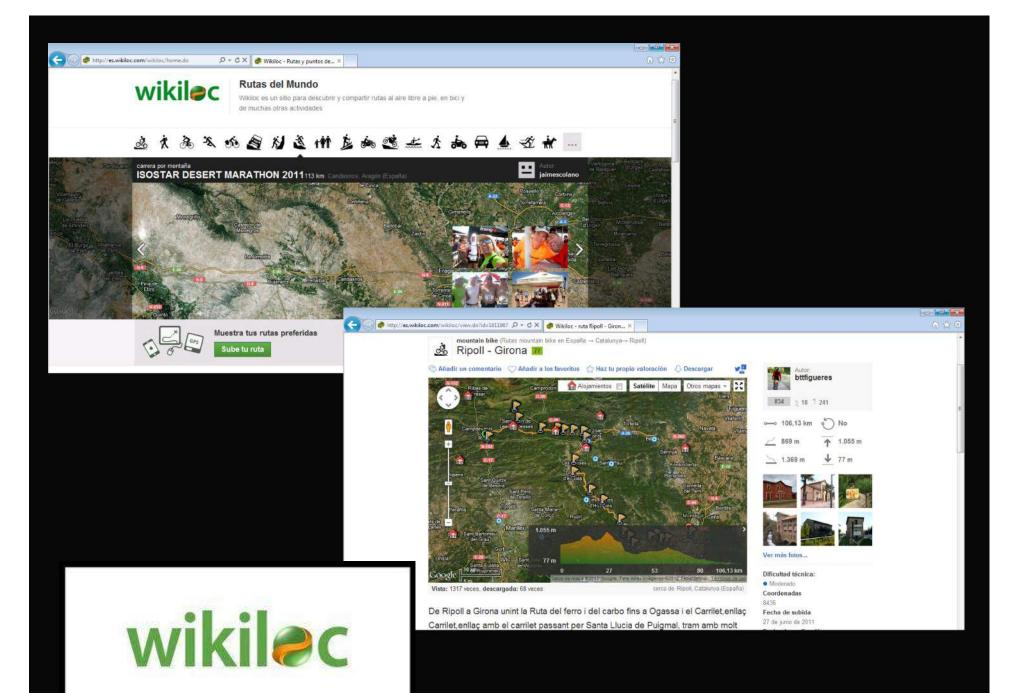
















After all, paper still exists...

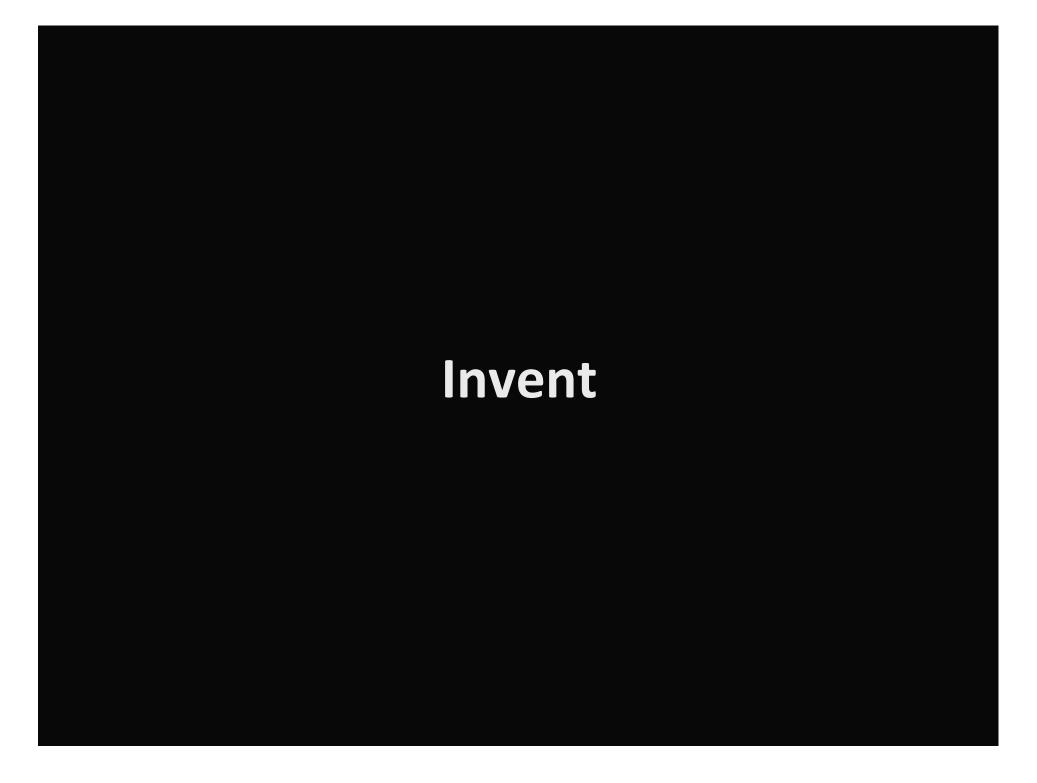




GUIDE AND MAP OF THE SERVICES ALONG THE ROUTE

ENG



































## Thank you









